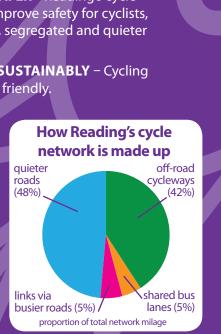


Reading's cycle network connects all the town's major public facilities, employment and leisure areas with almost 37 miles of principle routes, of which 17 miles are segregated from general traffic.

Here's why more and more people are choosing cycling to get around Reading:

- GETTING THERE FITTER Cycling is one of the best forms of exercise.
- GETTING THERE ON TIME In Reading cycling is, particularly at peak times, more reliable and frequently faster than travelling by car.
- GET THERE FOR LESS No fares, no fuel, no road tax, no parking charges.
- GETTING THERE SAFER Reading's cycle network aims to improve safety for cyclists, providing off-road, segregated and guieter routes.
- **GETTING THERE SUSTAINABLY** Cycling is environmentally friendly.

Reading is also served by three national cycle routes that link with Reading's network for long distance travel.



Your detailed guides to **Reading's cycle routes**

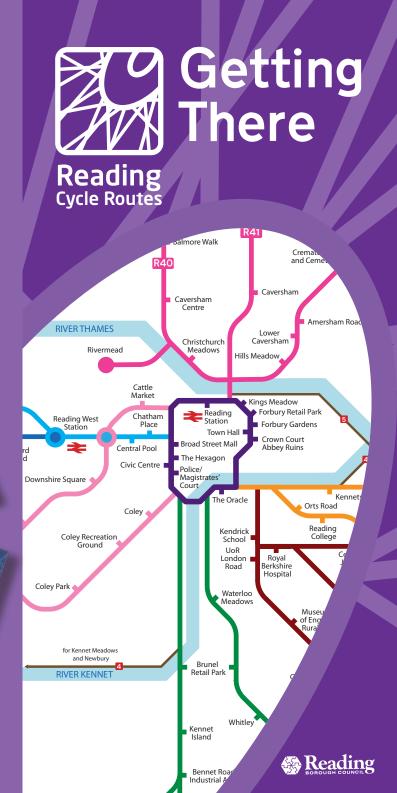
Detailed maps of Reading cycle routes detailing facilities on each of the routes* and of the full network, including linking routes are available from council facilities and on line.

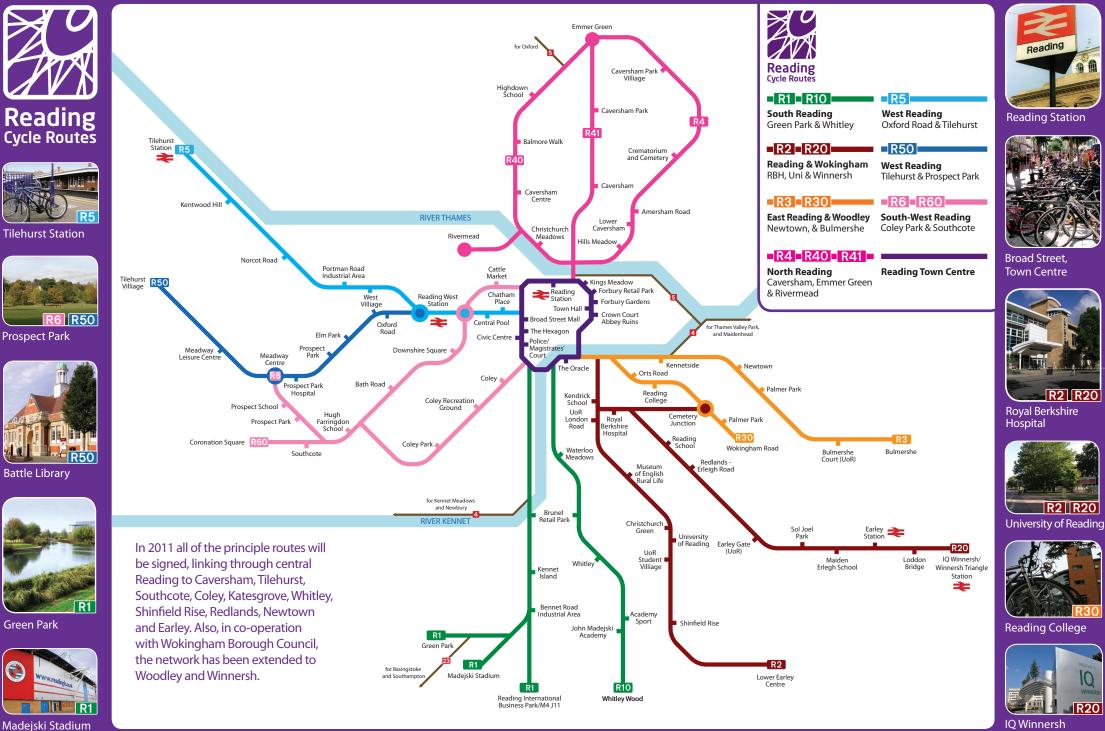
South Readin

* North Reading routes available in 2011.

Reading

0118 937 3737 or www.reading.gov.uk





Reading